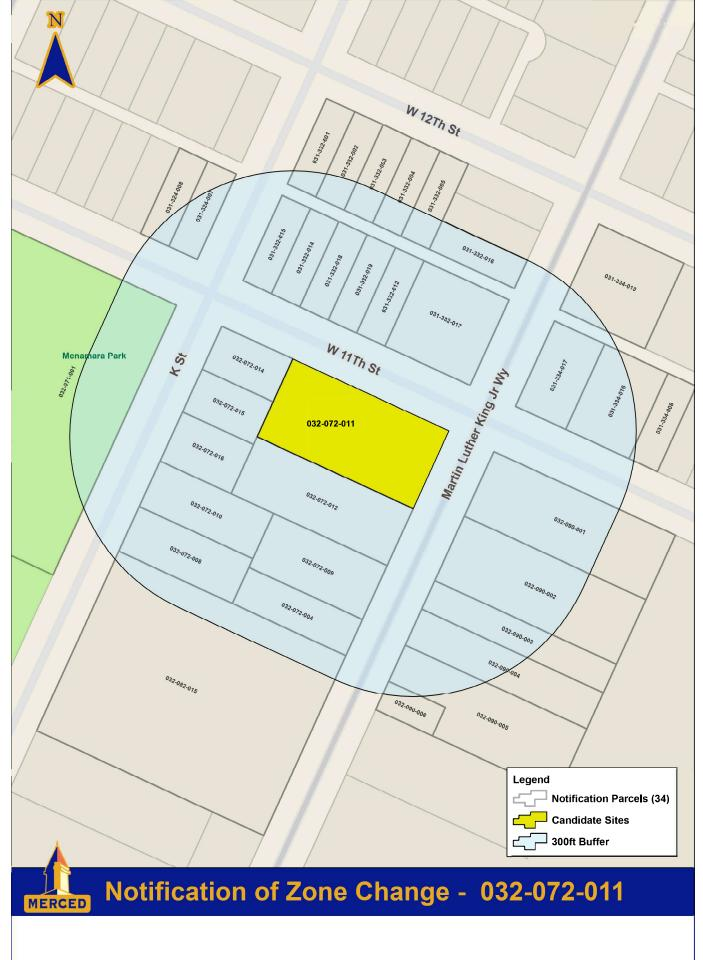
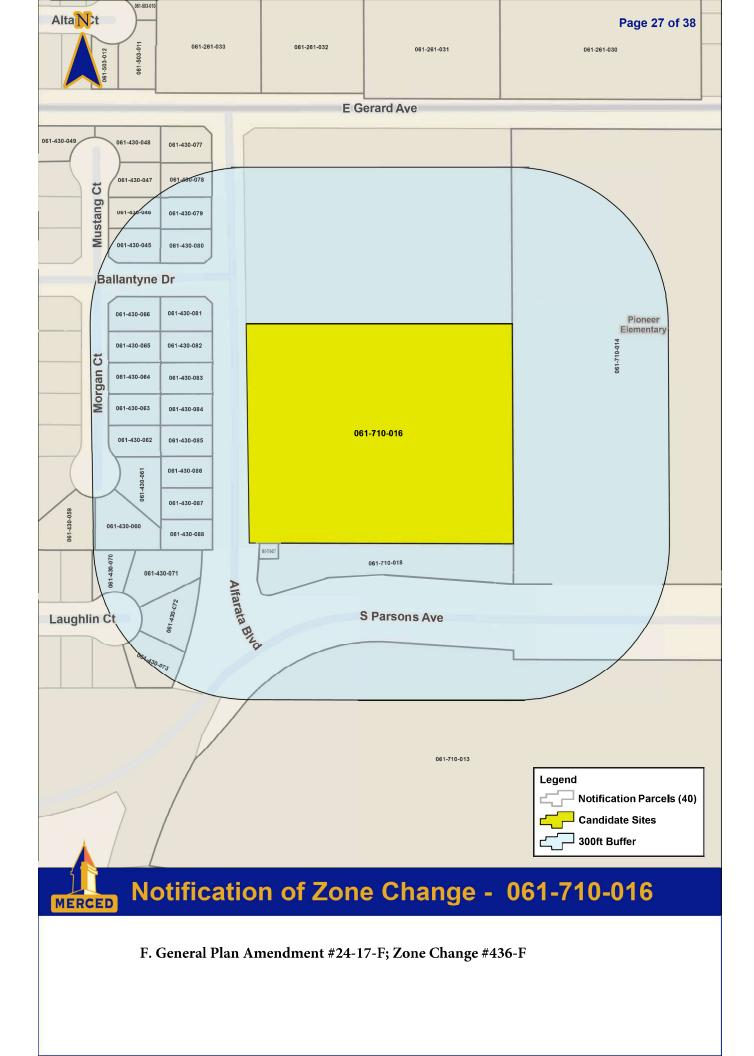
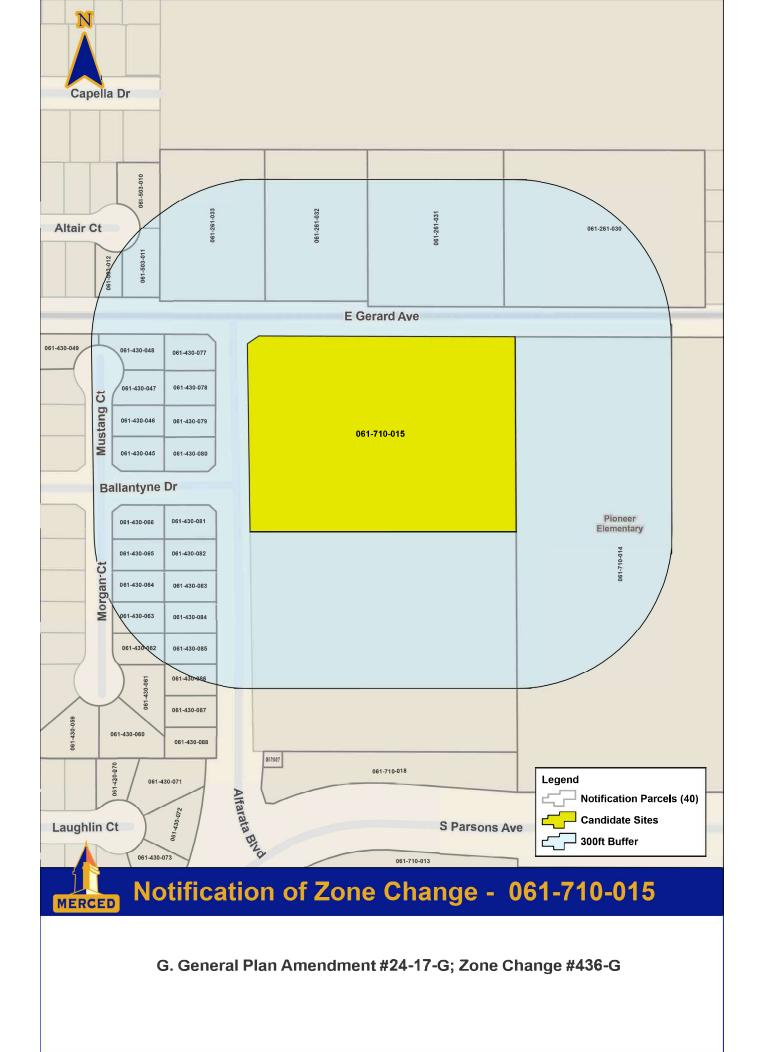


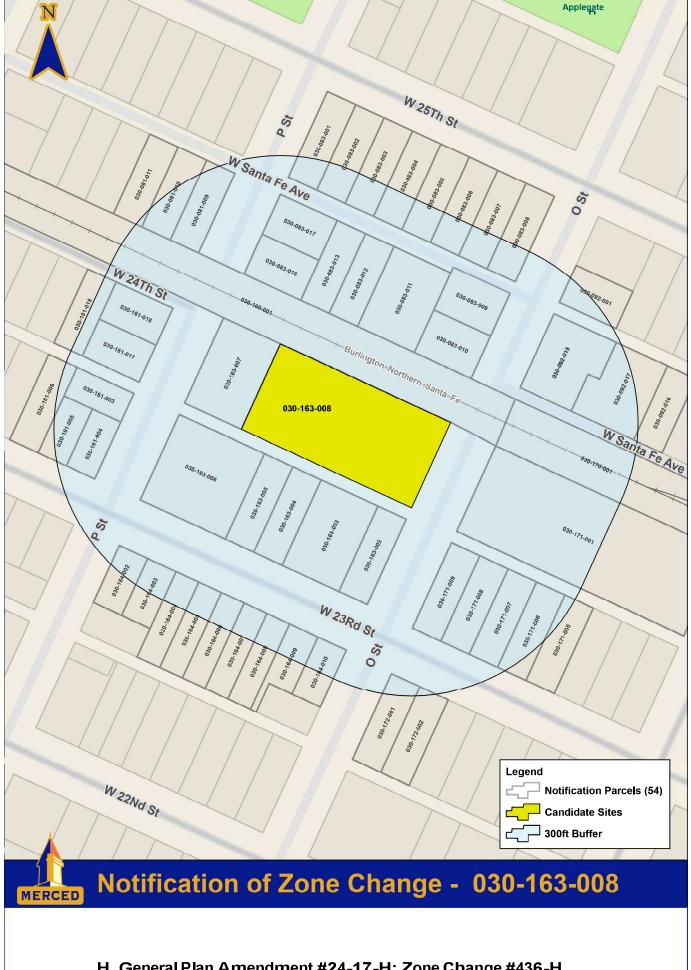
D. General Plan Amendment #24-17-D; Zone Change #436-D



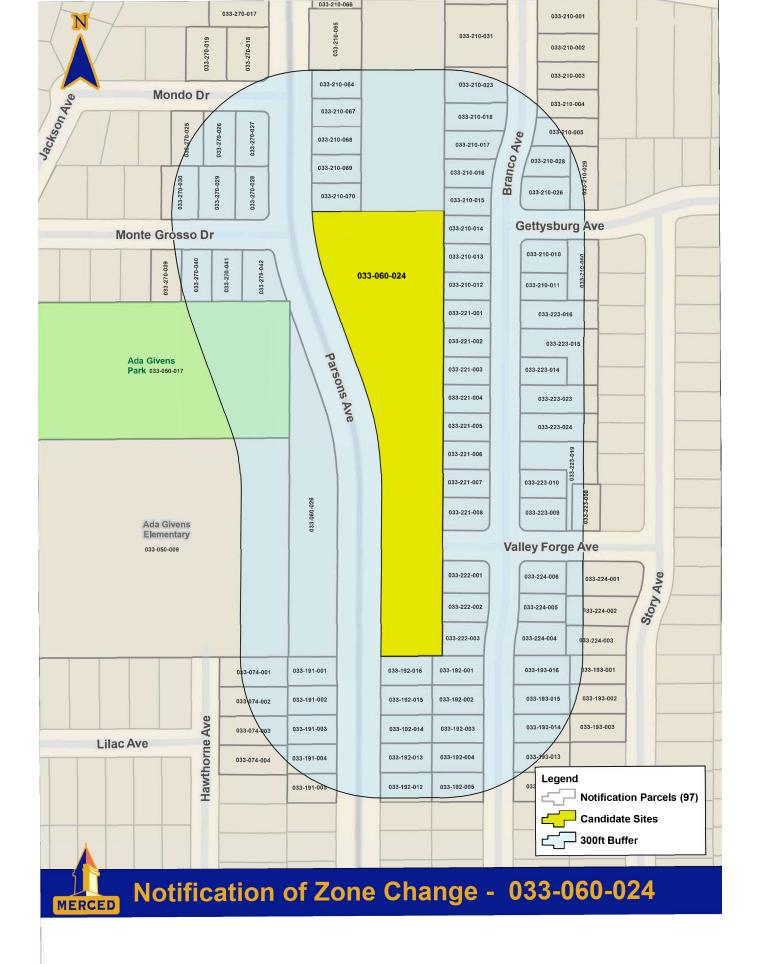
E. General Plan Amendment #24-17-E; Zone Change #436-E



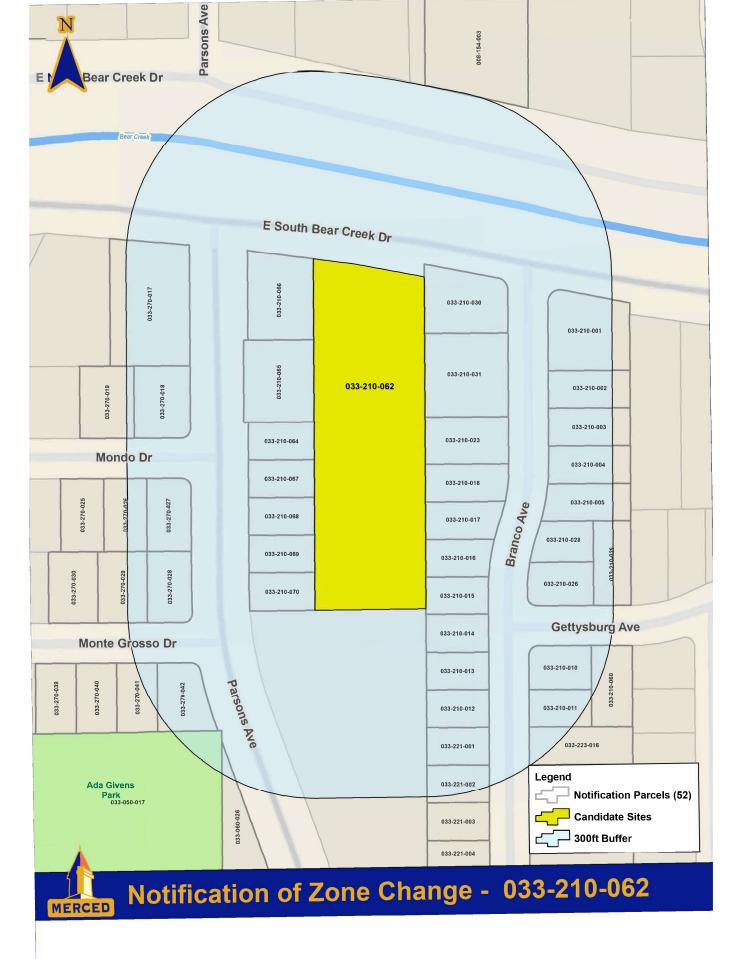




H. General Plan Amendment #24-17-H; Zone Change #436-H



I. General Plan Amendment #24-17-1: Zone Change #436-I

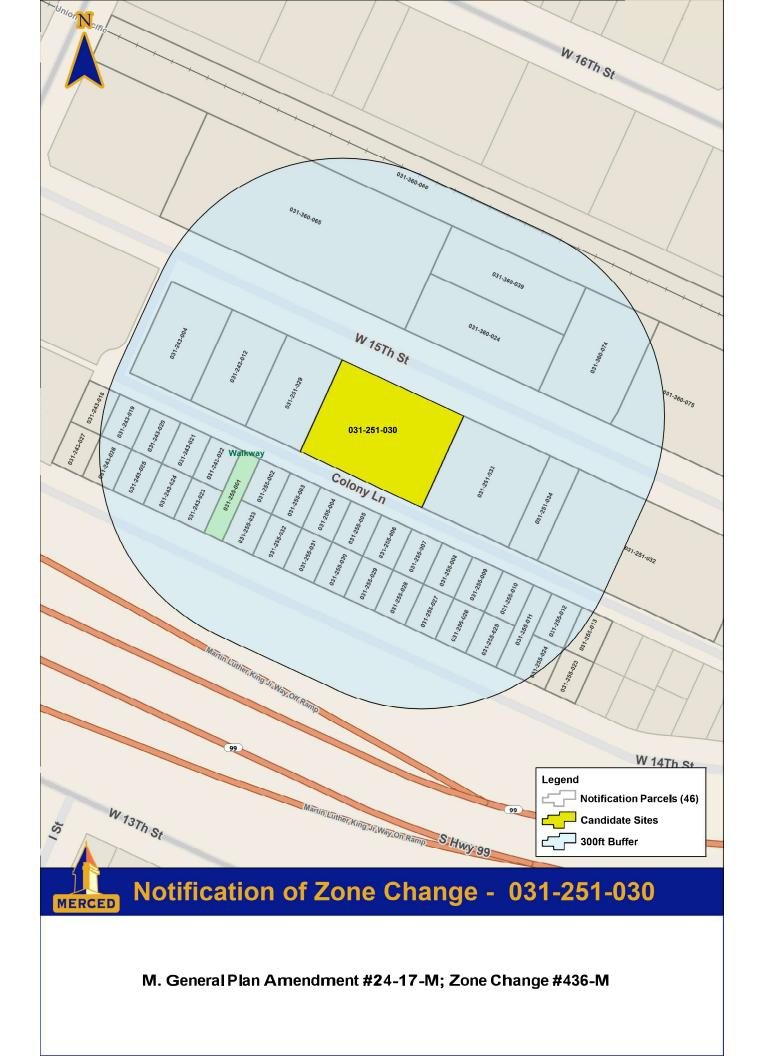


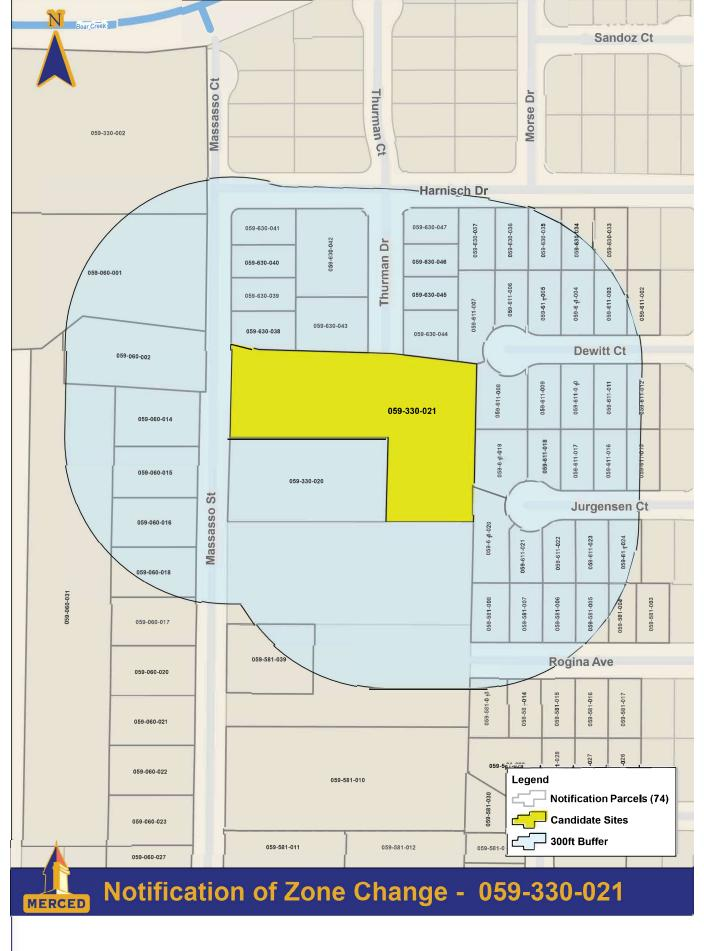
J. General Plan Amendment #24-17-J; Zone Change#436-J



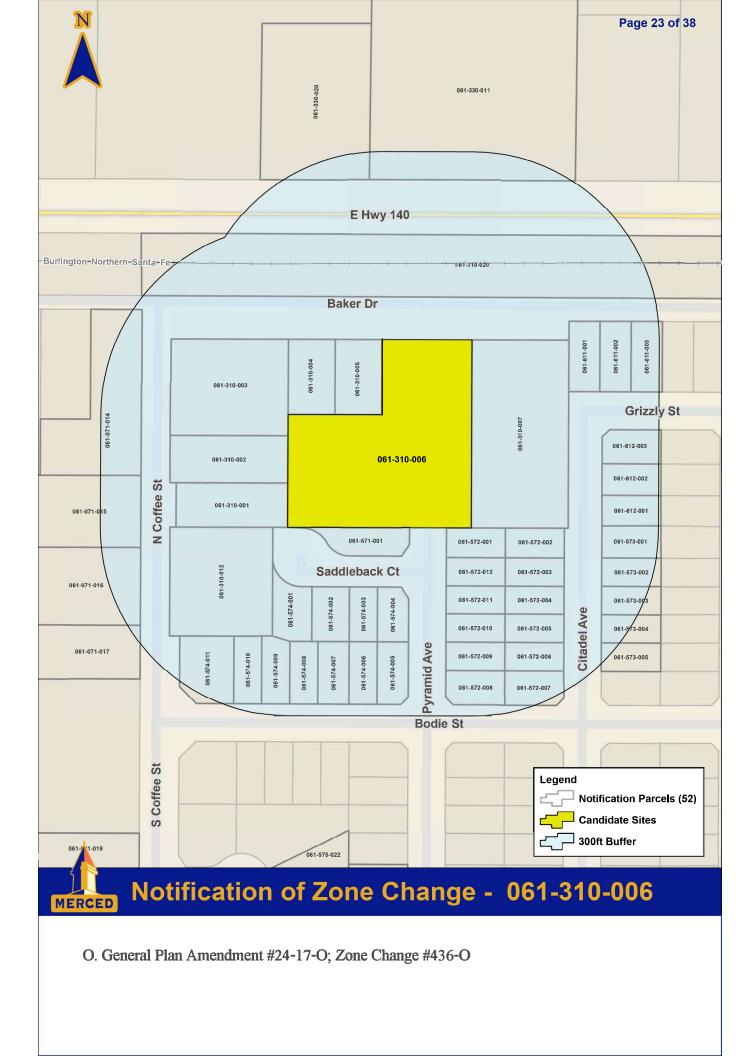
K. General Plan Amendment #24-17-K; Zone Change #436-K

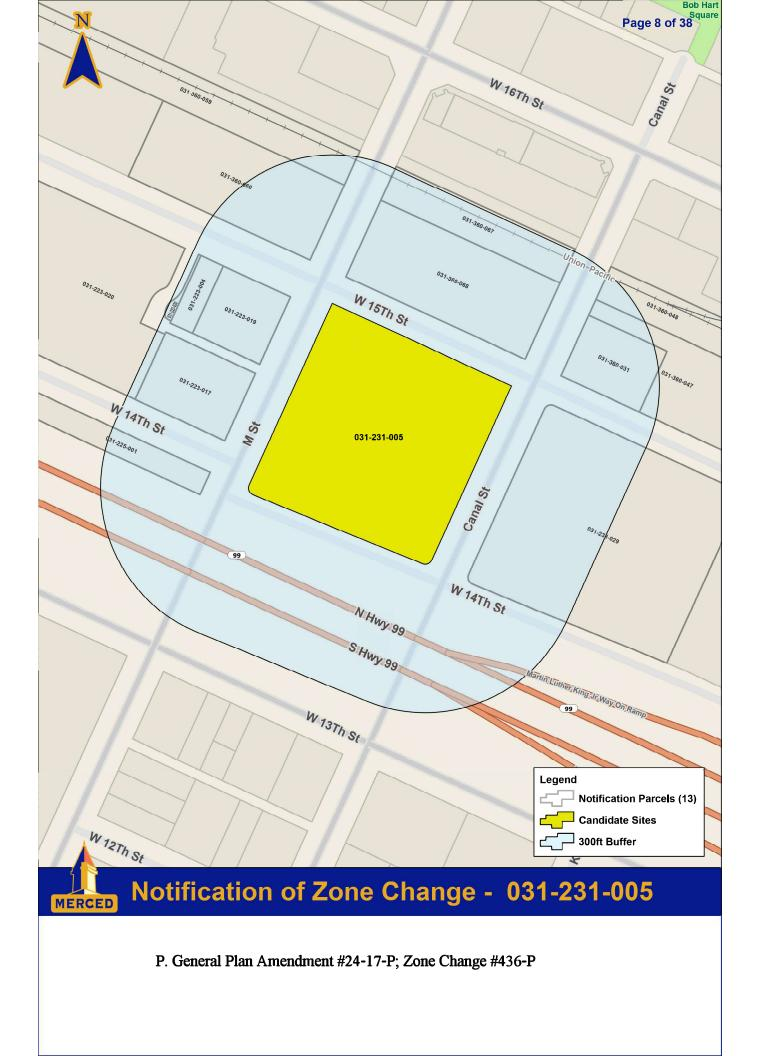


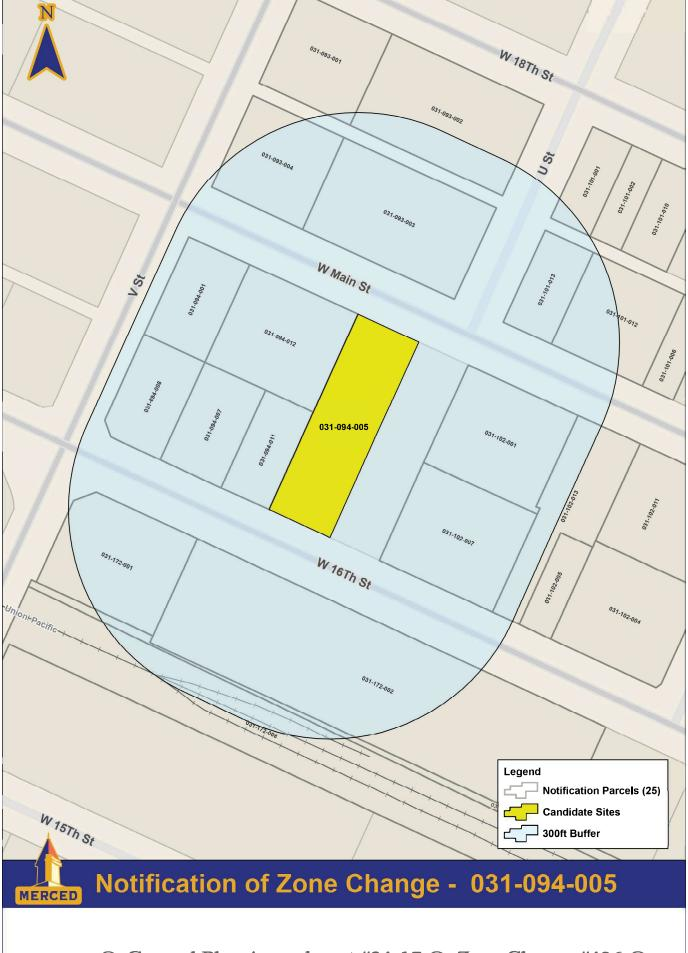




N. General Plan Amendment #24-17-N; Zone Change #436-N

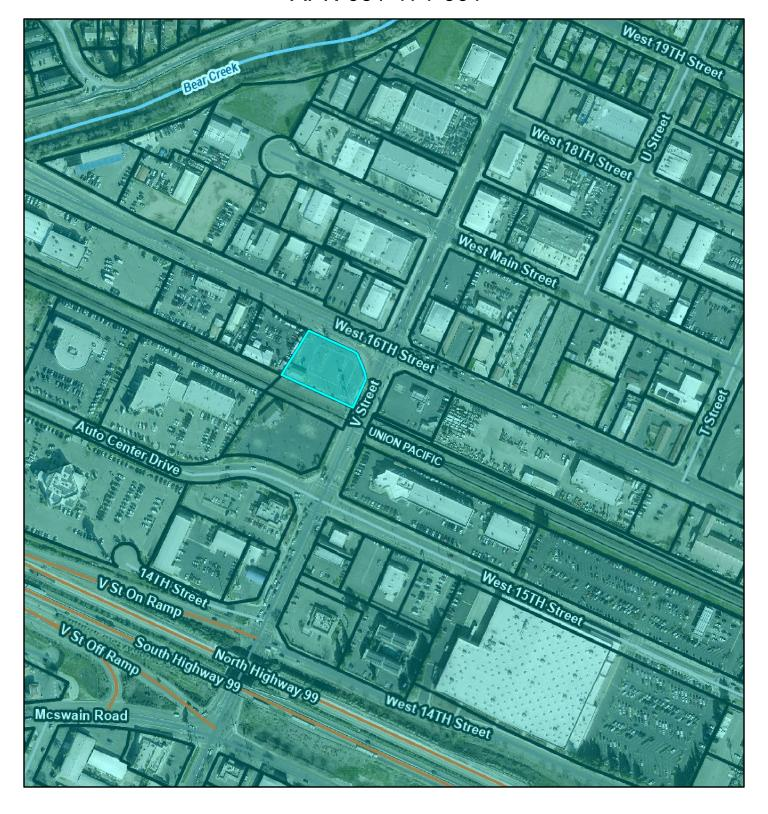






Q. General Plan Amendment #24-17-Q; Zone Change #436-Q

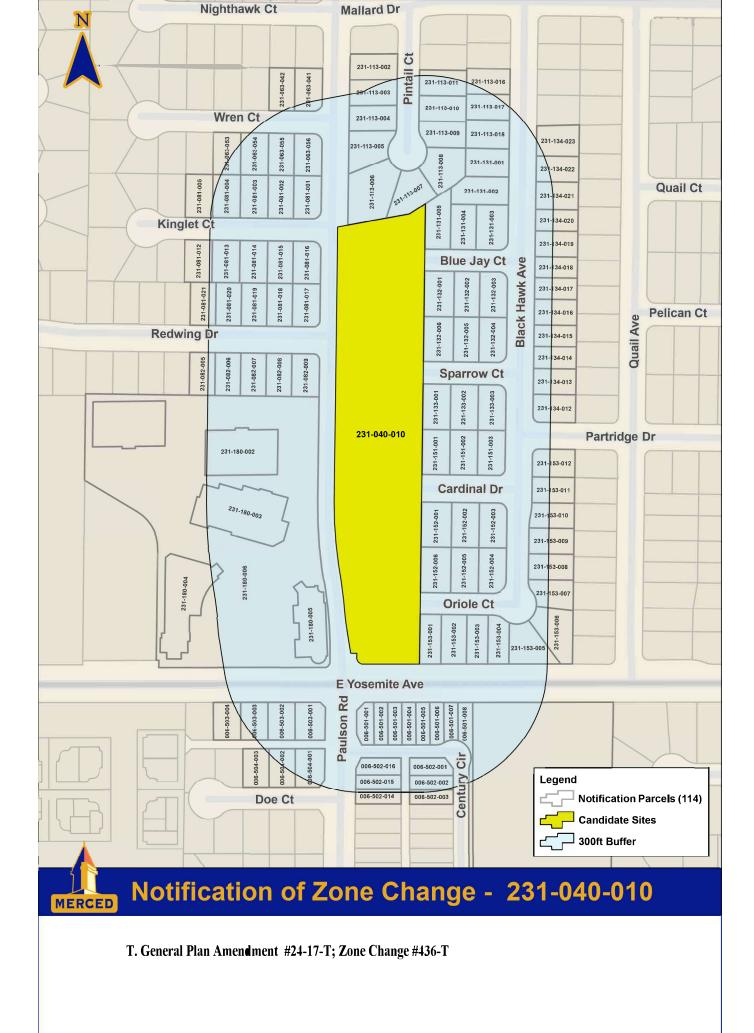
APN 031-171-001

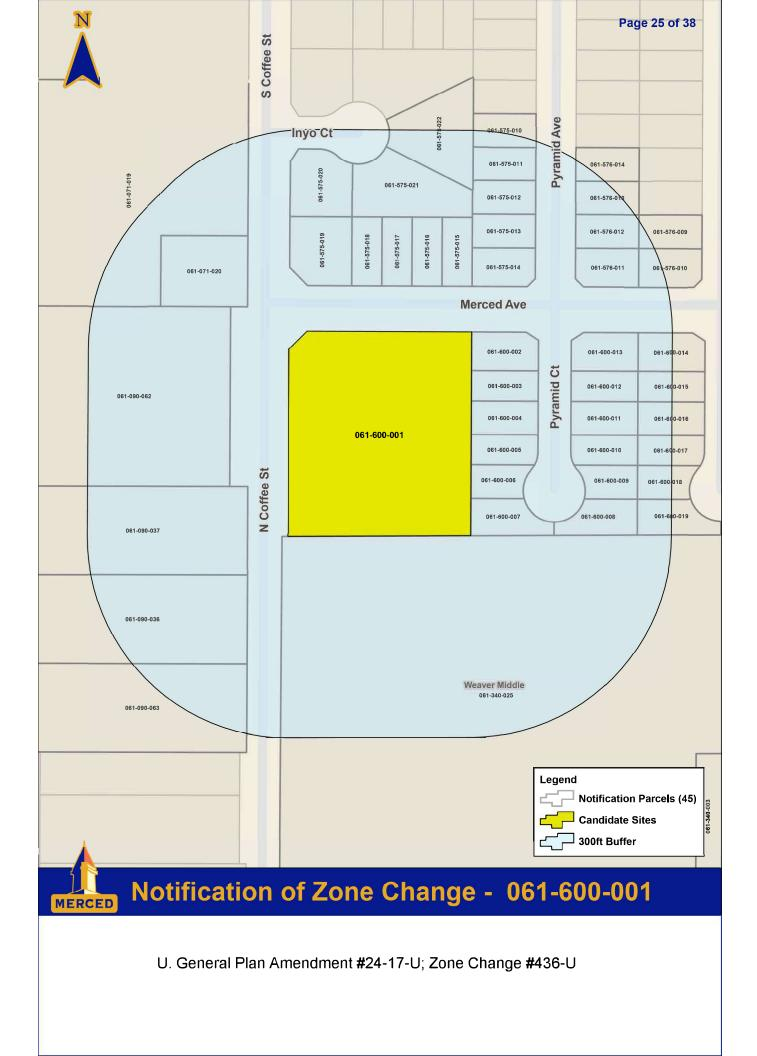


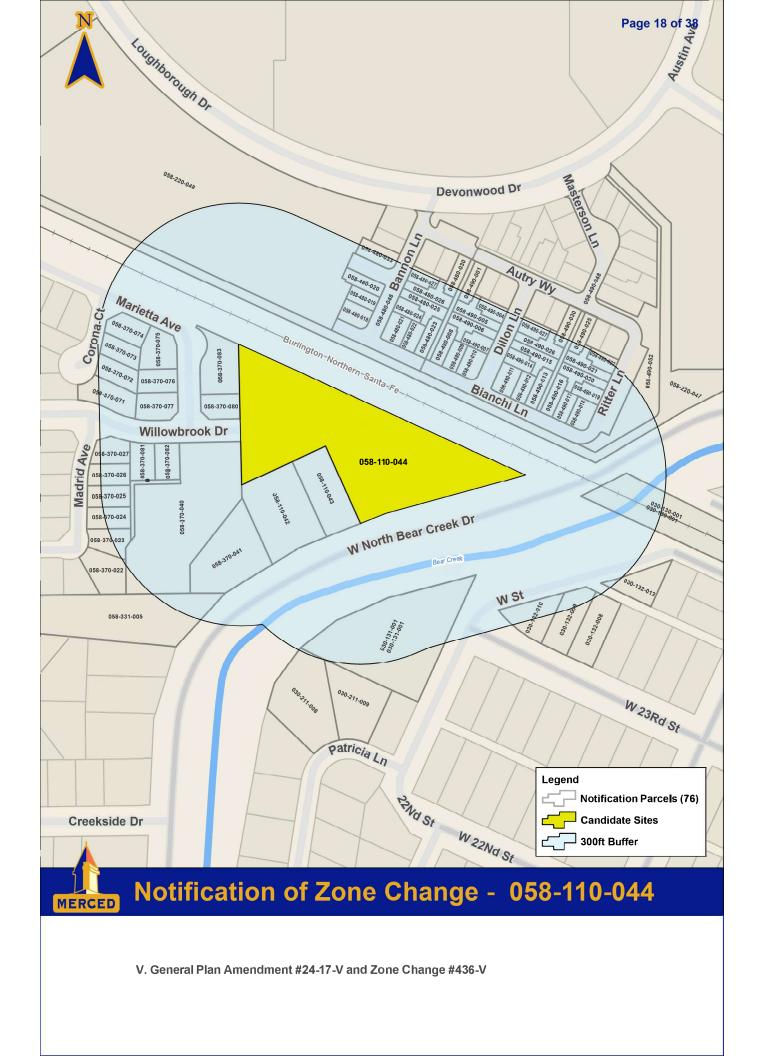
R. General Plan Amendment #24-17-R; Zone Change #436-R

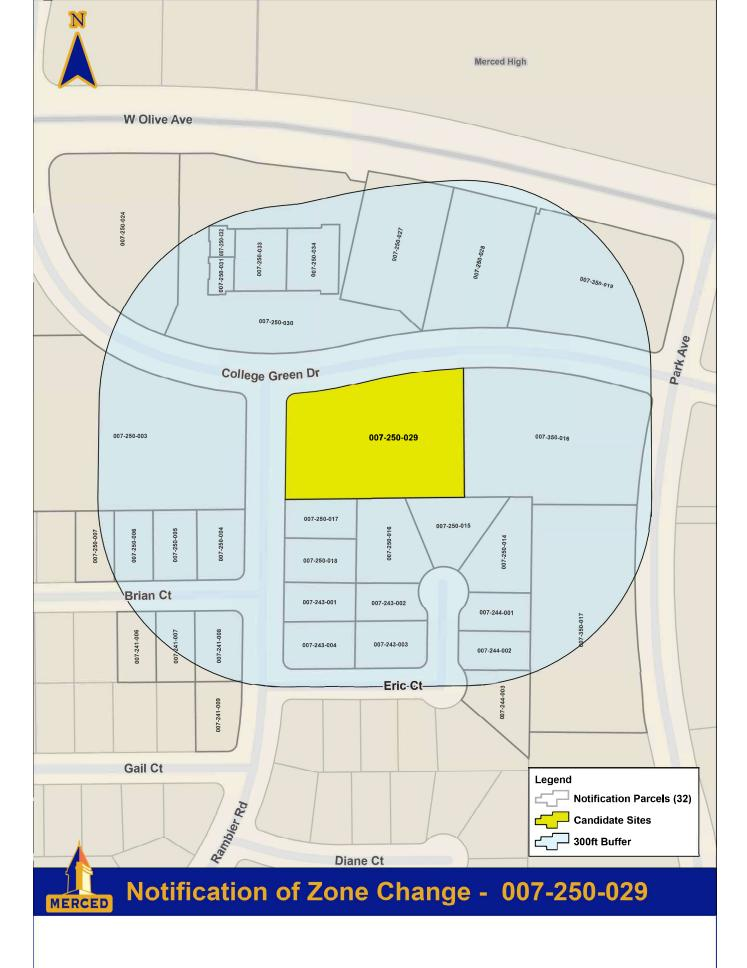


S. General Plan Amendment #24-17-S; Zone Change #436-S

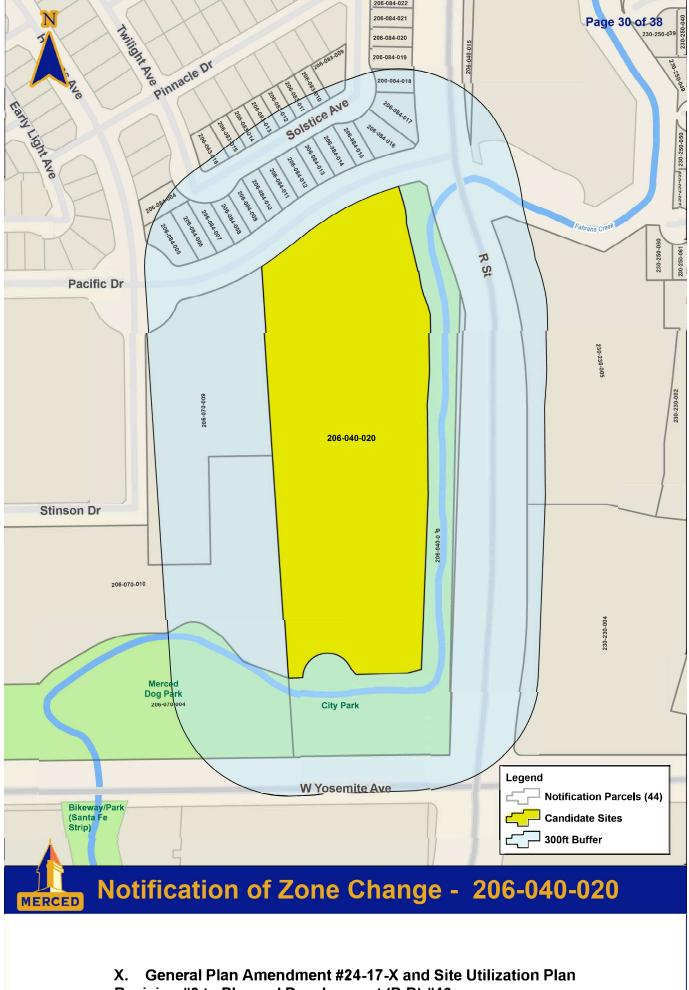




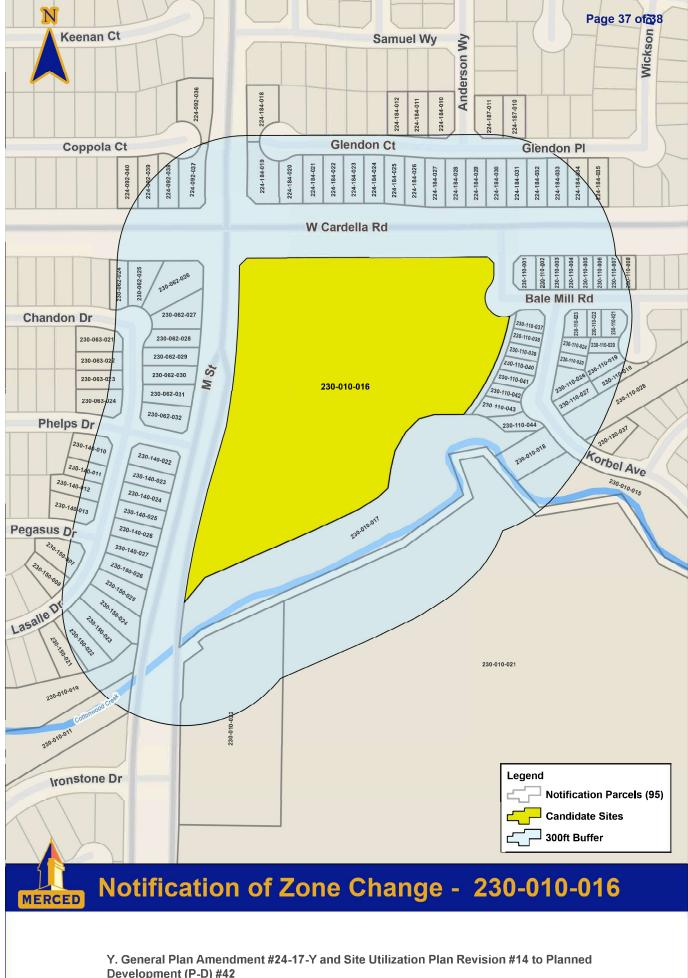




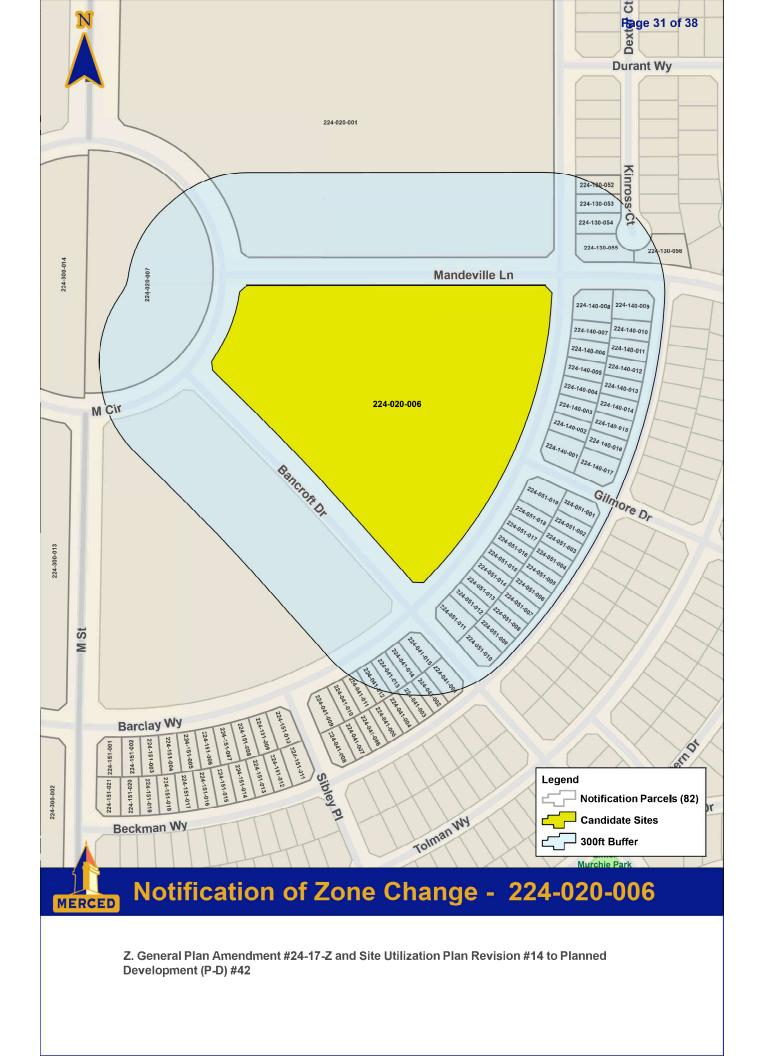
W. General Plan Amendment #24-17-W and Site Utilization Plan Revision #19 to Planned Development (P-D) #4

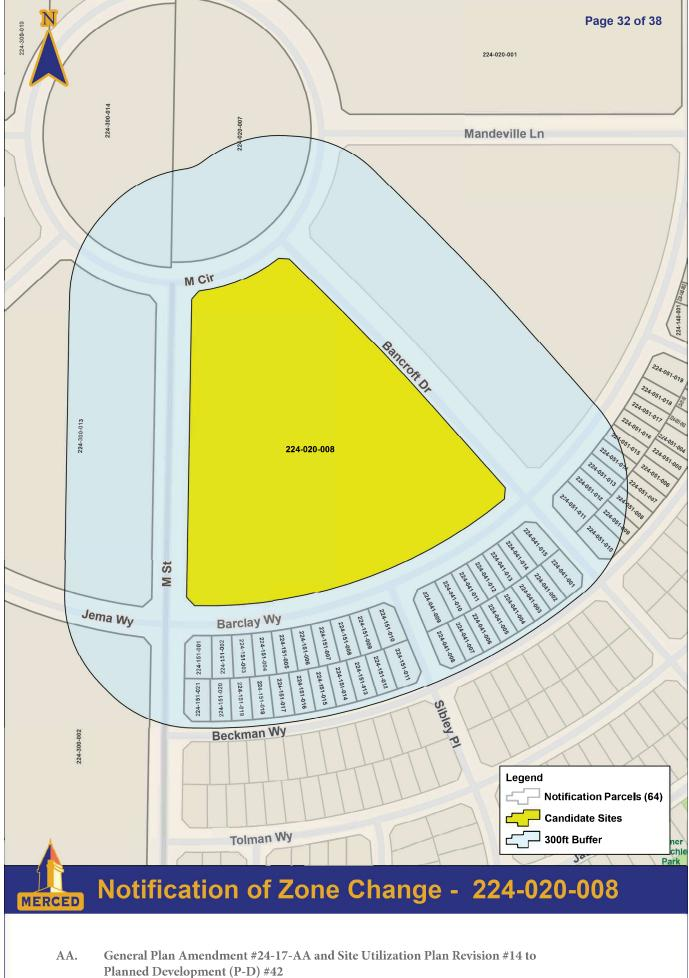


Revision #8 to Planned Development (P-D) #46

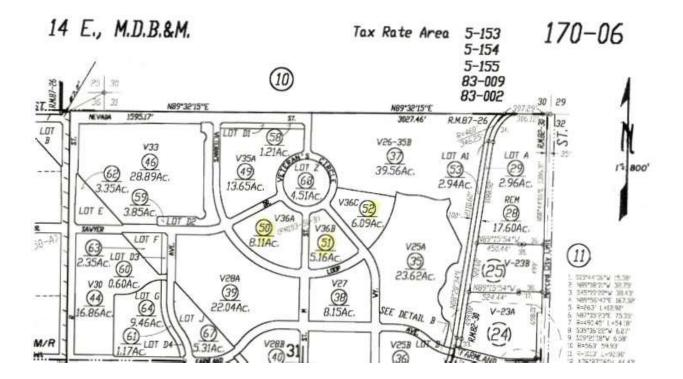


Development (P-D) #42





Planned Development (P-D) #42



Notification of Zone Change

APNs 170-060-050, 170-060-051, and 170-060-052

Site BB. (8.11 acres); Site CC. (5.16 acres); and Site DD. (6.09 acres).

General Plan Amendment #24-17-BB; SUP Rev. #14 to Planned Development (P-D) #42. The General Plan Amendment would change the General Plan designation from High Medium Density Residential (HMD) to High Density Residential (HD). The SUP Rev. would change the Site Utilization Plan designation from High Medium Density Residential to High Density Residential.